DC Circulator Proposed Expansion: Public Hearing



East of the River Expansion: Skyland to Potomac Avenue via Barracks Row





Agenda

- Welcome
- About DC Circulator
- General Q & A
- Public Hearing
- Next Steps



About

DC Circulator

- Started 2005 with 2 routes
- Currently operating 6 routes
- High frequency service
- Low fare structure
- Short routes—no longer than 55 min. long
- Limited stops—3 to 4 stops per mile
- Fast connectivity, mobility and access to activity centers

Service

DC Circulator vs. Metrobus

DC Circulator

- Operates on a 10 minute headway
 - East of the River Expansion will operate from 6 AM – 7 PM
- Limited stop service—3-4 stops per mile
- Transfers between Circulator routes is free
- Easy to understand routes, schedule and fare structure

Metrobus

- Operates on a 10-15 minutes during peak hours; and 20-30 minutes during off peak.
- 8-10 stops per mile

Recommended Expansion

Phase I: Near-Term (FY 2012-2015)

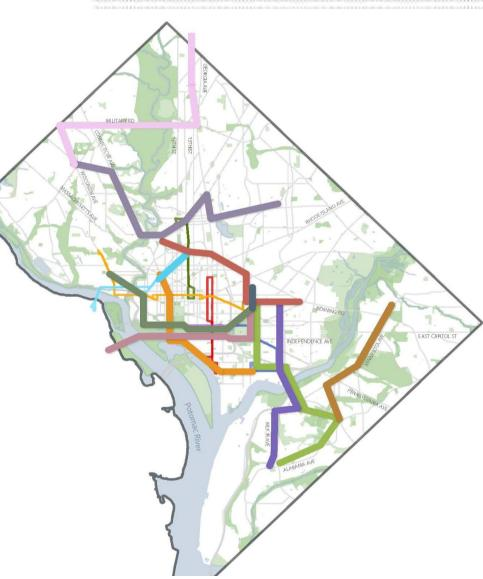
- East of the River Expansion—Skyland to Potomac Ave via Barracks Row
- Union Station—Navy Yard extension to NoMa
- Dupont Circle-Georgetown-Rosslyn extension to U St/Howard University
- North Mall—Union Station to Georgetown
- South Mall—Union Station to Arlington Cemetery
- Dupont Circle—Southwest Waterfront Navy Yard

Phase II: Mid-Term (FY 2016-2018)

- Adams Morgan—H St NE
- St. Elizabeth's Campus/Congress Heights—H St NE
- Tenleytown—Brookland

Phase III: Long-Term (FY 2019-2020)

- Tenleytown—Silver Spring
- Minnesota Avenue to Skyland



Planning Process:

East of the River Expansion: Skyland to Potomac Avenue via Barracks Row

- The Circulator Transit Development Plan called for ending service on the Convention Center-SW Waterfront line and introducing a new Circulator route connecting the activity center at Skyland to the activity center at Barracks Row/Eastern Market/Potomac Avenue.
- At the first community meeting held on June 6th residents greatly preferred a crossing on the 11th Street Bridges versus South Capitol Street. Interest was expressed in service to the Harris Teeter in Ward 6.
- At the second community meeting on July 12th DDOT introduced separate new routes instead of extending the current Navy Yard route, because of the desire to go across 11th Street Bridge.

Proposed Changes:

to Service

- DDOT proposes to reroute Union Station buses:
 - Right turn on Constitution and left on 2nd Street; establishing a new turnaround adjacent to Union Station.
- Union Station Navy Yard route will no longer serve the Union Station garage level:
 - it will proceed from 2nd and Massachusetts Avenue NE to 1st and Massachusetts, stop at the new stop
 location on Columbus Circle at the flagpoles, turn right on F Street NE, and return southbound on 2nd Street.
- Transfers to the Georgetown—Union Station route:
 - Passengers may transfer at this new stop and ride it up into the garage, or walk across the front of Union Station to the other side to access Georgetown-bound buses.
- Stops located at Louisiana and D Streets NE will no longer be served.
- DDOT analysis shows this routing will be 5 minutes shorter than the current routing. As a result this service change should improve the on-time performance and reliability of this route considerably.

Proposed Changes:

Stop Consolidations

Eliminations

- EB Wisconsin @ P St NW
- WB Wisconsin @ P St NW
- WB Wisconsin @ N St NW
- EB M @ 31st NW

Consolidations

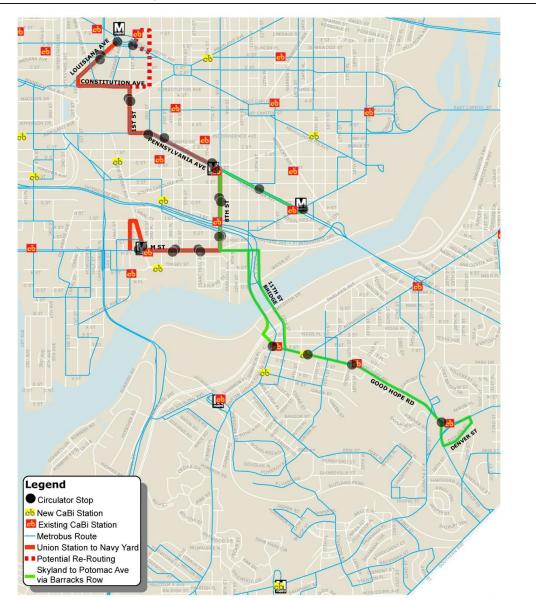
- Consolidate WB stops at K @ 18th, K @ 19th, and K @ 20th into one stop at K @ 19th
- Consolidate EB stops at K @ 18^{th} and K @ 19^{th} into one at K @ 19^{th}


Additional Stop(s)

• 35th and Wisconsin stop

Skyland to Potomac Avenue Metro Expansion

Proposed East of the River Expansion







Next Steps

- DDOT will host a second public hearing which will be a continuation of today's hearing, Thursday, August 4th 2011 at the Anacostia Library from 6:00-7:30p
- DDOT will host their 2nd Semi-Annual DC
 Circulator Meeting in Early Fall 2011.
- Service for the East of the River Expansion will commence **October 3, 2011**.



Public Hearing

- Each person will be given two (2) minutes to provide their testimony on service changes and/ or expansion
 - Please state your name, street address and ward prior to providing you testimony
- Should your time expire if time permits after all who wish to testify have completed you may return to conclude your testimony
 - Maximum 2 minutes additional time per person
- If you do not wish to testify before the public verbally please feel free to take a comment form to provide written testimony.

Contact Information

Aaron Overman

Interim Associate Director Progressive Transportation Administration Services (202) 673-1736 <u>Aaron.Overman@dc.gov</u>

